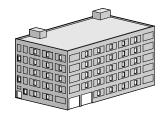
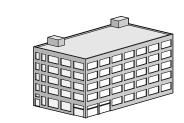


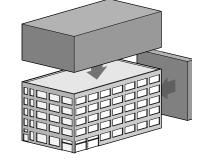
LOCATION MAP



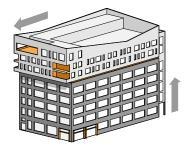
Existing conditions



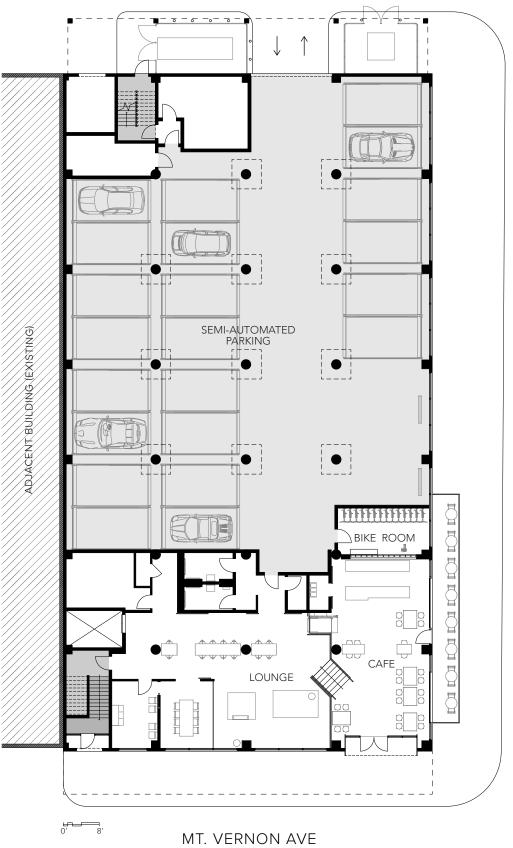
Enlarged openings



Additions to top and north face



Additions shifted and sculpted



CONCEPTUAL DEVELOPMENT DIAGRAMS

GROUND LEVEL & SITE PLAN WAREHOUSE

